





InCLIMATE

Integrating Climate Resilience in E.U. Higher Education

Grant Agreement Number 2020-1-EL01-KA203-078946

Intellectual Output O4 report

"Pre-ordinated cognitive structure"

Due date of deliverable: 2021/03/31

Actual submission date: 2021/03/31

InCLIMATEIdentifier:	Intellectual Output O4 report
Author(s) and company:	Oxford Brookes University – OBU
	Dr Maurizio Sibilla – Senior Research Fellow
	Dr. Esra Kurul – Reader
Output/Activity	04
Document status:	draft / <u>final</u>
Confidentiality:	confidential / restricted / public

Co-funded by the Erasmus+ Programme of the European Union



KA2 - Cooperation for innovation and the exchange of good practices KA203 - Strategic Partnerships for higher education





Call 2020 Round 1 KA2 Cooperation for innovation and the exchange of good practices

KA203 - Strategic Partnerships for higher education

The European Commission support for the production of this publication does not constitute an endorsement of the contents which reflects the views only of the authors, and the Commission cannot be held responsible for any use which may be made of the information contained therein.

Table of Contents

1.

2.

2.3 How to develop c-mapping

2.3.1 Create c-maps

2.3.2Create Thematic maps

3. Results achieved

- 3.1 Target group with access to database
- 3.2 Knowledge base created
- 3.3 Training material

4 Dissemination activities

- 4.1. Overview
- 4.2 Communication
- 4.3 Social media
- 4..4 Assignments
- 4.50ther tools

Bibliography

Annexes





2.3 How to develop c-mapping

Climate change is complex. This complexity mainly emanates from the need to integrate disciplinary knowledge and expertise, both technological and managerial, in an interdisciplinary context to find buildable solutions that improve actual urban resilience strategies. However, training and education in professional silos, and the resultant fragmentation of the academy are significant barriers to integration. This lack of integration is one of the reasons behind the low process towards a low carbon society.

This report presents the methodology, which was adopted to develop a tool and process to activate a knowledge integration and exchange within an interdisciplinary learning environment. It describes and justifies the approach to developing an innovative learning approach founded substantially on a novel application of cognitive maps and meaningful learning activities (MLAs) in exploring sustainable strategies for climate change.

The 1992 Rio Summit has firmly placed the concept of sustainability in the development discourse (Taleghani et al. 2011). It also called for a radical change in education and training to develop and disseminate knowledge about sustainability. Programmes that focus on integrating discrete professional knowledge and tools which facilitate integration have emerged(Schon 1984; Annan-Diab and Molinari 2017). The integrated design paradigm, which involves practitioners, researchers, educators and students, is a recent example (Schauppenlehner-Kloyber and Penker 2015).

The integrated design paradigm requires new skills to achieve a balance between the design process and the final product (Bashier 2014; Alagappam 2015). These skills have been neglected until now (Lawrence 2015). Although this paradigm is widely recognised as relevant (Gano 2015), it has not been integrated into the traditional educational programmes, which are based on the design studio environment (Koch et al. 2002).

There are several issues with the traditional pedagogical approach. This work underlines three issues:

1) it is based on a teacher-centred methodology. Self-directed learning should be at the core of knowledge integration (Kek and Huijser 2011; Galford et al. 2015);

2) the traditional approach is focussed on the studio and the artistic aspects of design (Koch et al. 2002; Bashier 2014);

3) it focuses on high quality outputs, while the new approach focuses on identifying problems (Koch et al. 2002; McAllister 2014).

The integrated design paradigm can deal with these issues as it aims to develop cognitive skills in order to go beyond design as form making (McAllister 2014). As noted by Altomonte (2009), future professionals are required to be more equipped with advanced technical skills in order to deliver sustainability. This is required of today's young practitioners (Torres-Ramírez et al. 2014; Ismail et al. 2017).

These arguments are also valid for exploring climate change and urban resilience issues. Therefore, an innovative approach to education is needed to reconcile creativity and rational decisions in an interdisciplinary learning context. This report conceptualises this approach, presenting the result of the 04 activity: the development of a Pre-Ordinated Cognitive Structure.

Method and tools to develop the Pre-Ordinated Cognitive Structure





Call 2020 Round 1 KA2 Cooperation for innovation and the exchange of good practices KA203 - Strategic Partnerships for higher education

The cognitive approach, including the associated mapping technique, is the starting point. It emerged in the field of psychology and has brought about innovation in education and training in many other areas (Barrows 1996). There are several approaches to the concept map construction. Our approach is akin to Novak's (Novak 1991), which elaborates thinking process for design. Novak's approach is also well integrated with MLAs (Novak 2011). A brief introduction of this approach is provided to better understand the integrations regarding the integrated design paradigm.

Novak's approach starts with the definition of a focal question (see Figure 1). Concepts that form the answer are ordered in terms of their importance. Phrases which connect the concepts are added and labelled (Zubrinic et al. 2012). Concepts are presented as hierarchies with general concepts at the top, and specific concepts at lower levels (Novak and Cañas 2008). Each concept has a specific role, each relation explains such role, and the sequences of connections define a meaningful discourse related to the focus question. Therefore, the hierarchical organization visualises the thought process through which the focal question has been answered.

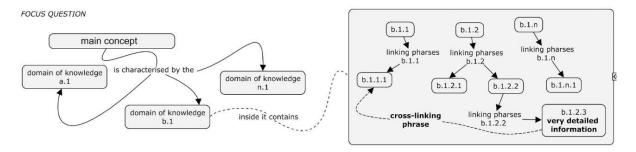


Figure 1. Elements of a Cognitive Map (Sibilla, 2017)

This cognitive structure is considered to be a sound base for developing MLAs in order to elaborate or integrate thought processes. We adopt Jonassen et al.'s (Jonassen et al. 1999; Jonassen and Strobel 2006) MLA classification: observant and manipulative; constructive and reflective; intentional; complex and contextual; collaborative and conversational. (Jonassen et al. 1999) introduce "Intentional activity", which can be related to making sense and valuing each level of the map hierarchy. It can be associated with the subject's competencies. Hence, it refers to the ability to construct a sequence of focal questions which reflect the thought process. This process allows user to visualise pieces of knowledge and thus it facilitates the knowledge exchange and integration.

Our approach proposes the development of a Pre-Ordinated Cognitive Structure (POCS), which has been dedicated to interdisciplinary topics related to climate change and urbane resilience. It has been developed in a computer environment using C-map Tools Software, which supports the elaboration of Novak-style maps.

One of the main features of the POCS is that the information collected will come from research approaches which are normally isolated: inductive and deductive. The former substantially uses scientific papers in order to collect information that comes from advanced studies on different topics concerning climate change. The latter involves the user's knowledge in order to explore how the concept can be integrated.

In addition, the former refers to the activity O4, herein presented. The latter refers to the teaching activities (C1 and C2), which will involve staff and students respectively.





Call 2020 Round 1 KA2 Cooperation for innovation and the exchange of good practices KA203 - Strategic Partnerships for higher education

The POCS is an Ontology about climate change; it is not a simple map of it. In fact, it includes domains of knowledge (i.e. that represent relevant focus questions) and proposes a preliminary series of connections among concepts, building meaningful discourses on climate change and urban resilience from multiperspective views.

The scope is to facilitate orientation, comprehension and modelling of complex themes, developing verbal and non-verbal communication abilities. We adopt a semi-automatic mapping technique (Zubrinic et al. 2012) to ensure greater precision in the identification of concepts and relationships. In this context, the POCS provides information, which has to be contextualized, manipulated, articulated and discussed by users in order to explore interdisciplinary strategies and solutions.

The next section illustrates the procedure to build the POCS in order to explain the connection between the O1, O4, C1 and C2 activities.

2.3.1 Create c-maps

The procedure is divided into the following steps:

- Selection of journal papers
- Word-frequency analysis and pattern detection
- Bibliometric map development
- Cognitive map structure definition

Selection of journal papers

1.2.1

Each partner collected a series of documents and journal papers concerning the topic of climate change and urban resilience with a particular focus on their disciplinary perspectives as part of the O1 activity.

The coordinator of the O4 activity (Oxford Brookes University) asked for a selection of three relevant open access journal paper. These journals had to be open access in order to be included in the POCS, which will be disseminated as an OER. All these papers were uploaded into NVIVO, a software for qualitative analisis.

208	OBU_2018_Distributed Renewable and Interactive Energy Systems
200	OBU_2019_Towards a typology of intermediaries in sustainability transitions
PDE	OBU_2020_Sociotechnical typologies for national energy transitions
200	ROMATRE_ 2018_Resilience and open space
208	ROMATRE_2018_Scenario's evaluation by design
200	ROMATRE_2019_Evaluating and Planning Green Infrastructure
PDF	UAUIM_2012_A framework for urban climate resilience
PDF	UAUIM_2014_Transformational_resilience_thinking
200	UAUIM_2015_Vulnerability and resilience of transport systems
PDF	UPO_2016_Improvement of resilience of urban areas by integrating social perception in flash-flood risk man
PDF	UPO_2016_Towards an Urban Resilience Index A Case Study in
205	UPO_2018_Resilience to Cope with Climate Change in UrbanAreas_The RESCCUE Project

Figure 2. Process of journal paper collection





Word-frequency analysis and pattern detection

A word-frequency analysis was conducted in order to point out the most relevant concepts used in literature. The analysis was conducted at the partner level. As a result, a list of relevant concepts was identified for each partner. The figure below shows an example of the hierarchical visualisation concerning the concepts collected. It shows how some concepts are common between different disciplines (i.e. resilience). At the same time, It points out what concepts characterise a specific domain of knowledge.



Figure 3. Word-frequency analysis result

However, the word-frequency analysis is not sufficient to explain how the concept was used in literature. In order to resolve this lack, a pattern analysis was carried out. The pattern analysis is very useful because, on the one hand, it allows us to contextualise concepts; on the other hand, it allows an integration among the disciplinary perspective. Indeed the pattern analysis starts identifying relevant concepts. As pointed out above, this was done at the level of the partner. For example, the concept "Climate Change Adaptation) emerged as one of the most relevant concepts for all partners. Through the pattern analysis is possible to identify the context concerning its use. Firstly, the analysis pointed out what sources used this concept and then it identifies a specific relevant contextualisation (figure below).



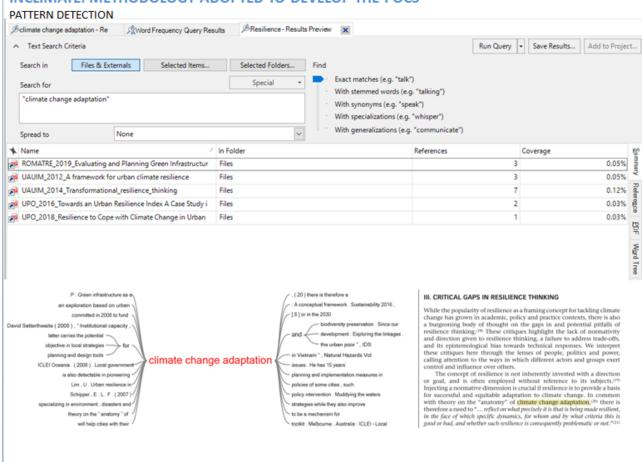


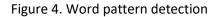
Call 2020 Round 1 KA2

Cooperation for innovation and the exchange of good practices

KA203 - Strategic Partnerships for higher education

INCLIMATE: METHODOLOGY ADOPTED TO DEVELOP THE POCS





Bibliometric map development

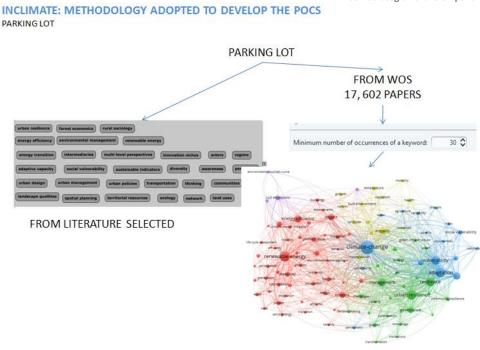
As a result of the prior step, a set of relevant concepts were identified. However, these concepts refer to a very restricted number of journals. In addition, it was not possible to visualise the connections of these concepts within a broader vision. In order to resolve this gap, a bibliometric analysis was carried out. This analysis was developed as follows. For each partner, a combination of relevant concepts was used to run a search adopting a WoS platform.

- Eco-innovations, Forest Economics, Forest Ecosystems
- Renewable Energy, Energy Efficiency, Environmental Management
- Built Environment, Energy system, Environmental Design
- Adaptative Capacity, Social Vulnerability, Sustainable Indicators
- Urban Design, Urban Management, Urban Policies
- Landscape Quality, Spatial Plannign, Territorial Resources

As a result, 6 bibliometric maps were developed. Then this search was unified, delivering a unitary bibliometric map.







FROM BIBLIOMETRIC ANALYIS

Figure 5. Bibliometric map development

The bibliometric map acts as a visual "parking lot" within the POCS. The parking lot is a set of concepts, which are not connected to each other, but they can reduce the effort of users to remember or to produce connections. POCS is developed in a computer environment so that multimedia file can add to the map.

By doing so, all relevant information was collected in order to elaborate the POCS. The POCS is a concept map characterised by the components of the novakian map.

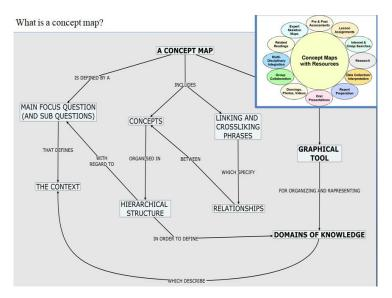


Figure 5. Generic structure of conceptual map in Novakian style.

The Pre-Ordinated Cognitive Structure



The POCS proposes the following focus question:

• What concepts characterise climate change and urban resilience issues from your point of your

The first focus question (FQ) must be generic in order to be understandable by all disciplines and level of prior knowledge. In addition, the FQ points out that the map seeks to promote the user's perspective. The organisation of the POCS is simple. The Climate Change concept is located at the top of the map; it is the main topic. Then, taking into account the information collected during the prior phase, the POCS is articulated in two ramifications. On the right, the POCS lists some concept concerning the consequence of climate change. On the left, it lists three main concepts, which refer to strategies to solve the issue. The image below, which represents the POCS is a static visualisation. When the POCS is used with the support of Cmap-Tools, additional information can be acquired by the user.

Each component with the symbol (*) has additional information. The icon at the bottom of the concepts indicated the link to additional external documents (e.g. maps, journal papers, web-site among other). By doing so, the POCS is delivered as an OER ready to be adapted and implemented in relation to the user's scopes and the learning environment where it will be used.

The map presents some essential connections useful to activate the user's prior knowledge through the application of the MLAs.

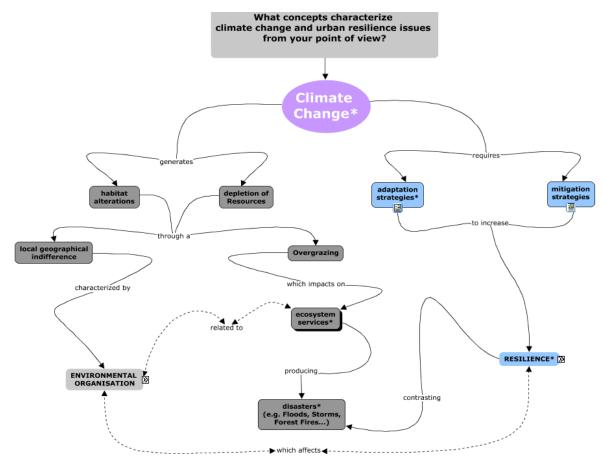


Figure 6. The Pre-Ordinated Cognitive Structure.

Furthermore, the map takes into account the domains which represents the background of the member of the InClimate consortium: Natural Environment and Built Environment. This distinction is replicated





both on the right and left side of the map. This articulation suggests the user to work within the domain, which better characterises his/her background.

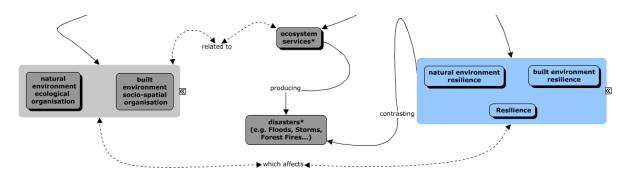


Figure 7. Natural and built environment domains stressed by the POCS

The Pre-Ordinated Cognitive Structure on Cmap-Tools

As anticipated the POCS has been disseminated as an OER through the public servers of Cmap-Tools. Here, the istruction to find and use the map are provided.

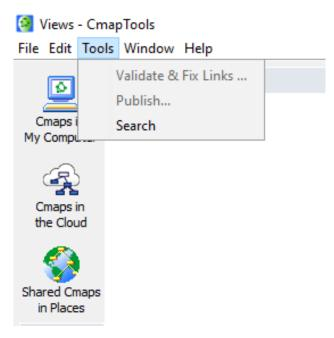


Figure 8a. 1) Open cmap and go on TOOLS - SEARCH





Call 2020 Round 1 KA2

Cooperation for innovation and the exchange of good practices KA203 - Strategic Partnerships for higher education

Search		-		×
Where to Search:	What to Search:			
🗕 🔇	Indimate_c1 v	Search	Nex	xt
My Cmaps Places	Total Found: 2 Elapsed Time: 1 second			
O Restrict search to these locations:			Sto	q
Type Location	Resources found			
	INCLIMATE_C1 IHMC Public Cmaps (2)/INCLIMATE_C1 didatic materials for the first intensive course			^
	INCLIMATE_C1 IHMC Public Cmaps/INCLIMATE_C1 didatic materials for the first intensive course			
Add Remove				
Select Resource Types to Return:	Double click an entry to view, and/or drag and drop to target			~
Select	- Hide Refine Search		Clos	se

Figure 8b. 2) Clink on Refine Search and select Place. Then write Inclimate_c1. Select the folder IHMC Public Cmaps(2) (in blue).

File Edit Tools Window Help		IHMC Public Cmaps (2) - INCLIMATE_C1	—		\times
InClimate_Pre-Ordinated Cognitive Structure InClimate_Pre-Ordinated Cognitive Structure InClimate_POCS_R1.cmap InClimate_Training Materials InClimate_Training Materials InClimate_ORCUP_01 Inclimate_ORCUP_02 Inclimate_ORCUP_03	File	Edit Tools Window Help			
IN-CLIMATE_POCS_R1.cmap InClimate_Training Materials C1 GROUP_01 GROUP_02 GROUP_03		INCLIMATE_C1		\ \	/ 主
GROUP_04		 IN-CLIMATE_POCS_R1.cmap InClimate_Training Materials C1 GROUP_01 GROUP_02 GROUP_03 GROUP_04 C2 IN-CLIMATE_POCS_R1.cmap IN-CLIMATE-01_LIST OF CONCEPT_NAME_SURN 			N

Figure 8c. 3) Download the file you need.

2.3.2 Create Thematic maps





Call 2020 Round 1 KA2 Cooperation for innovation and the exchange of good practices KA203 - Strategic Partnerships for higher education

Thematic maps (TMs) are those point out the user's perspective related to the topic proposed by the POCS. At the first stage, TMs will provide an answer to the same FQ proposed by the POCS. Subsequently, TM will be able to deal with other more detailed issues. This depends on the learning environment where the POCS will be used.

Therefore, TMs is a tool to improve the information collected in the POCS Inclimate projects proposes two learning moments where TMs will de developed: the first and second intensive course dedicated to staff and students, respectively.

Figure 9 shows how to develop and implement the pre-ordinated cognitive structure (POCS) as planned into the proposal.

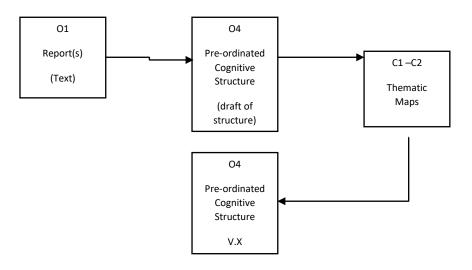


Figure 9. Process to develop and implement the pre-ordinated cognitive structure (POCS)

Figure 10 presents the preliminary structure of a TM, which answer a generic focus question (the same as the POCS). This template is provided as learning material, and it will be adopted during the C1 and C2 course.

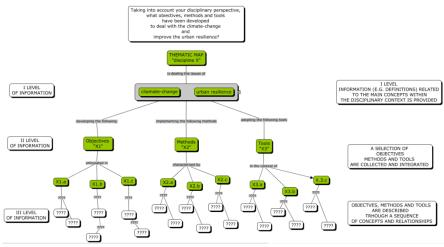


Figure 10. Thematic Map template.



Call 2020 Round 1 KA2



Cooperation for innovation and the exchange of good practices

KA203 - Strategic Partnerships for higher education

Each partner will be engaged in a process to personalise this preliminary structure, during the C1/2 activities In addition, the TMs will be discussed during a brainstorming phase.

Please, note that it will not be necessary to cover all the disciplinary implications related to Climate-Change and Urban Resilience, but each partner will be called to point out some relevant aspects, with a particular focus on their expertise and background. This is because the map will be used to promote interdisciplinary knowledge exchange and integration. For this reason, TMs can be considered as "incomplete" and ready to be personalised by the user.

In order to elaborate the TMs a set of three excersise has been planned. They are articulated as follows:

- Phase 1-Individual The Participant has to elaborate a LIST OF CONCEPTS that characterizes • his/her prior knowledge concerning the FOCUS QUESTION
- Phase 2-Individual The Participant has to transform the LIST OF CONCEPTS into a THEMATIC MAP
- Phase 3-Collaborative *Participants* have to integrate their (THEMATIC MAP) • developing/customising the information collected into the POCS

The sequence of this exercise can be personalised.

TMs are relevant to integrating information into the POCS through a cognitve process rather than simply collecting information. In addition, TMs allow users to visualise specific concepts and connections, which allows other users to interact within the cognitive framework proposed. Phase three (Collaborative) is dedicated to this process of knowledge integration and exchange. Figure 11 shows how this process works in association with the Meaningful Learning Activities.

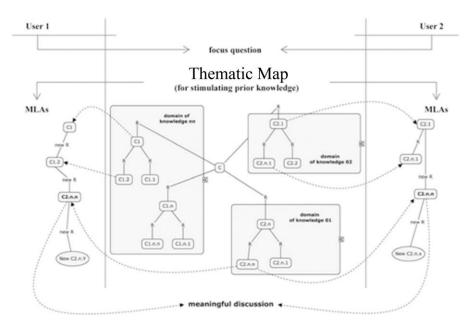


Figure 11. Thematic Map – Knowledge integration and exchange process. Each user proposes a set of concept and connection to elaborate his/her TM. The results are compared with other TMs. By doing so, Users are engaged in collaborative TM production, trying to point out common concepts and/or to discuss the disciplinary differences.

References



Erasmus+

Inclimate

Call 2020 Round 1 KA2 Cooperation for innovation and the exchange of good practices KA203 - Strategic Partnerships for higher education

- Alagappam V (2015) Appropriate Pedagogical Approaches For Conduct of Site Planning and Built Environment in Spatial Planning Education Programme. Int J buit enviroment Sustain 2:211–218
- Altomonte S (2009) Environmental education for sustainable architecture. Rev Eur Stud 1:12–21. https://doi.org/10.5539/res.v1n2p12
- Annan-Diab F, Molinari C (2017) Interdisciplinarity: Practical approach to advancing education for sustainability and for the Sustainable Development Goals. Int J Manag Educ 15:73–83. https://doi.org/10.1016/j.ijme.2017.03.006
- Barrows HS (1996) Problem-based learning in medicine and beyond: A brief overview. New Dir Teach Learn 3–12. https://doi.org/10.1002/tl.37219966804
- Bashier F (2014) Reflections on architectural design education: The return of rationalism in the studio. Front Archit Res 3:424–430. https://doi.org/10.1016/j.foar.2014.08.004
- Galford G, Hawkins S, Hertweck M (2015) Problem-based learning as a model for the interior design classroom: Bridging the skills divide between academia and practice. Interdiscip J Probl Learn 9:. https://doi.org/10.7771/1541-5015.1527
- Gano G (2015) Starting with Universe: Buckminster Fuller's Design Science Now. Futures 70:56–64. https://doi.org/10.1016/j.futures.2014.12.011
- Ismail MA, Keumala N, Dabdoob RM (2017) Review on integrating sustainability knowledge into architectural education: Practice in the UK and the USA. J. Clean. Prod. 140:1542–1552
- Jonassen DH, Peck KL, Wilson BG (1999) Learning with technology: A constructivist perspective. Spec Educ 16:0
- Jonassen DH, Strobel J (2006) Modeling for meaningful learning. In: Engaged Learning with Emerging Technologies. pp 1–27
- Kek MYCA, Huijser H (2011) The power of problem-based learning in developing critical thinking skills:
 Preparing students for tomorrow's digital futures in today's classrooms. High Educ Res Dev 30:329–341. https://doi.org/10.1080/07294360.2010.501074
- Koch A, Schwennsen K, Dutton TA, Smith D (2002) The redesign of studio culture: a report of the AIAS Studio Culture Task Force
- Lawrence RJ (2015) Advances in transdisciplinarity: Epistemologies, methodologies and processes. Futures 65:1–9
- McAllister K (2014) The design process making it relevant for students. Int J Archit Res ArchNet-IJAR 4:76–89
- Novak JD (1991) Clarify with concept maps: a tool for students and teachers alike. Sci Teach 58:45–49
- Novak JD (2011) a Theory of Education: Meaningful Learning Underlies the Constructive Integration of Thinking, Feeling, and Acting Leading To Empowerment for Commitment and Responsibility. Meaningful Learn Rev 1:1–14
- Novak JD, Cañas a J (2008) The Theory Underlying Concept Maps and How to Construct and Use Them. IHMC C 1–36. https://doi.org/Technical Report IHMC CmapTools 2006-01 Rev 2008-01
- Schauppenlehner-Kloyber E, Penker M (2015) Managing group processes in transdisciplinary future studies: How to facilitate social learning and capacity building for self-organised action towards





sustainable urban development? Futures 65:57–71. https://doi.org/10.1016/j.futures.2014.08.012

Schon DA (1984) The reflective practitioner. Harv Bus Rev 62:58–62

- Taleghani M, Ansari HR, Jennings P (2011) Sustainability in architectural education: A comparison of Iran and Australia. Renew Energy 36:2021–2025. https://doi.org/10.1016/j.renene.2010.11.024
- Torres-Ramírez M, García-Domingo B, Aguilera J, De La Casa J (2014) Video-sharing educational tool applied to the teaching in renewable energy subjects. Comput Educ 73:160–177. https://doi.org/10.1016/j.compedu.2013.12.014
- Zubrinic K, Kalpic D, Milicevic M (2012) The automatic creation of concept maps from documents written using morphologically rich languages. Expert Syst. Appl. 39:12709–12718